Improving Coordinated Flood Preparedness and Response Illinois Silver Jackets

Hank DeHaan

Rock Island and Saint Louis Districts

October 2011



US Army Corps of Engineers BUILDING STRONG_®

Illinois Silver Jackets Program

Illinois Team Developed in 2008 and Chartered in 2009

- Initiated in 2008 to coordinate Midwest flood repairs
- Chartered in 2009 to focus on reducing future flood risk

Illinois Silver Jacket Team

- Multiple Federal and State Agency Partners
- Federal: USACE, FEMA, NRCS, EPA, USGS, NWS, SBA, USFWS
- State: IEMA (Chair), IDNR, DCEO, IDOT

Current Priority Activities

- Coordinated Flood preparedness and response
- Flood risk assessment and communication
- Data sharing and tool development
- Flood damage mitigation
- Structural and non-structural solutions







Illinois Silver Jackets Program

Illinois Silver Jackets Group Development Considerations

- Overarching Goal: Reduce flood damage risk in Illinois
- Minimize redundancy to existing State and Federal groups
- Efficiently organize Silver Jackets efforts



Four Illinois Silver Jackets Focus Groups

- 1. Illinois Emergency Response Group Emergency preparedness and response
- 2. Illinois Mitigation Advisory Group Non-structural solutions
- 3. Illinois Flood Management Group Structural solutions
- 4. Illinois Policy Advisory Group Policy analysis







Illinois Silver Jackets Program

Illinois Silver Jackets Group Development Considerations

- Overarching Goal: Reduce flood damage risk in Illinois
- Minimize redundancy to existing State and Federal groups
- Efficiently organize Silver Jackets efforts



Four Illinois Silver Jackets Focus Groups

- 1. Illinois Emergency Response Group Emergency preparedness and response
- 2. Illinois Mitigation Advisory Group Non-structural solutions
- 3. Illinois Flood Management Group Structural solutions
- 4. Illinois Policy Advisory Group Policy analysis








Improving Coordinated Preparedness and Response

- Enhanced communication
- Jointly developing and sharing information
- Partnered implementation of Silver Jackets efforts







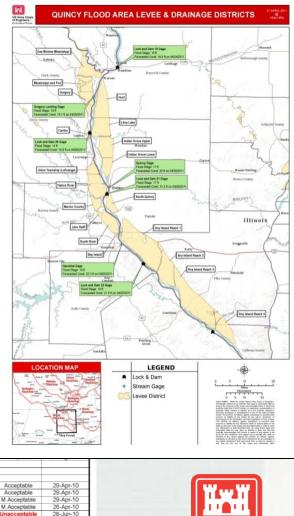


Enhanced Communication

- Communication plan
- Daily and weekly partner communication and updates
- Monthly and quarterly Silver Jackets meetings

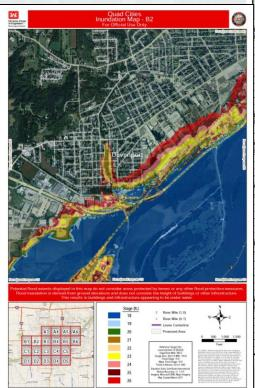


		Levee Type	Date of Inspection	
Roo	kford Flood Area			-
Brax	d Palmer			
1	Alpine Dam out of program	Fed		
2	DeKalb LFPP	Fed	1-Jul-2010	
3	Levings Lake Dam	Fed	14-Sep-2009	
	Page Park Dam	Fed	14-Sep-2009	
	Penny Slough D and L D	Fed	7-Jul-2010	
6	Loves Park Creek	Fed	6-Apr-2010	
7	South Branch Diversion Channel	Fed	14-Sep-2009	
8	Kent Creek LFP	Fed	14-Sep-2009	
9	Zuma-Canoe Special	Non-Fed	18-Aug-10	-
	sden Flood Area			
Bre	nt Anderson			
1	Ottawa Township H S Levee	Fed	17-Nov-09	-
	nton Flood Area			
Lan	ry Melaas			
1	Fulton LFP	Fed	4/19/2010 PI	
2	Galena LFP	Fed	Periodic	
3	Meredosia D & LD	Fed	25-Nov-2009	
	ad City Flood Area			
Jos	h Cackley/Bob Riebe			
1	East Moline LFPP	Fed	13-Oct-09	
2	Milan/Big Island LFP	Fed	10-Nov-09	
	Rock Island LFP	Fed	3-Nov-09	
		Fed		
5	Andalusia	Non-Fed	17-Nov-09	
Bur	lington Flood Area			-
	Fleischman			
	Bay Island D & LD	Fed	2-Dec-2009	
	Drury DD	Fed	1-Feb-2010	
	Henderson County DD No.1	Fed	20-Apr-2010	
	Henderson County DD No.2	Fed	20-Apr-2010	
5	Sub-District No 1 of Drain Unit 1	Fed	2-Dec-2009	
	ncy Flood Area			
	k DeHaan			
1	Hunt DD & RR, LRR, JCR	Fed	11-Nov-09	1
	Lima Lake DD	Fed	12-Nov-09	1
	Indian Grave DD	Fed	10-Nov-09	M
	Sny Island L & DD	Fed	16-Nov-09	M
5	South Quincy D & LD	Fed	5-Nov-09	Ur



Jointly Developing and Sharing Information

- Enhanced flood forecast info
- USACE National Levee Database access
- Illinois levee system conditions
- Critical levee elevations and freeboard forecasts
- Highly accurate inundation maps
- Overall flood risk



		Levee Type	Date of Inspection	Inspection Rating	Report to Sponsor
Ro	kford Flood Area		3		
Bra	i Palmer				
1	Alpine Dam out of program	Fed			
2	DeKalb LFPP	Fed	1-Jul-2010	M.Acceptable	3-Sep-2010
3	Levings Lake Dam	Fed	14-Sep-2009	Acceptable	3-Sep-2010
4	Page Park Dam	Fed	14-Sep-2009	Unacceptable	Pending - Se
5	Penny Slough D and L D	Fed	7-Jul-2010	M.Acceptable	3-Sep-2010
6	Loves Park Creek	Fed	6-Apr-2010	Acceptable	3-Sep-2010
7	South Branch Diversion Channel	Fed	14-Sep-2009	M.Acceptable	3-Sep-2010
8	Kent Creek LFP	Fed	14-Sep-2009	M.Acceptable	3-Sep-2010
9	Zuma-Canoe Special	Non-Fed	18-Aug-10	Unacceptable	14-Sep-10
	sden Flood Area				
	nt Anderson				
1	Ottawa Township H S Levee	Fed	17-Nov-09	Acceptable	19-Jan-10
liı	ton Flood Area				
ar	y Melaas				
1	Fulton LFP	Fed	4/19/2010 PI	LSC	
2	Galena LFP	Fed	Periodic	LSC	
3	Meredosia D & LD	Fed	25-Nov-2009	M.Acceptable	14-Sep-2010
)u:	d City Flood Area				
os	h Cackley/Bob Riebe				
1	East Moline LFPP	Fed	13-Oct-09	Acceptable	30-Oct-09
2	Milan/Big Island LFP	Fed	10-Nov-09	M.Acceptable	19-Mar-10
3	Rock Island LFP	Fed	3-Nov-09	M.Acceptable	2-Mar-10
4	Rock Island Arsenal (Gov)	Fed			
5	Andalusia	Non-Fed	17-Nov-09	M.Acceptable	19-Dec-09
u	lington Flood Area	-			
on	Fleischman				
1	Bay Island D & LD	Fed	2-Dec-2009	M.Acceptable	23-Jul-2010
2	Drury DD	Fed	1-Feb-2010	M.Acceptable	27-Aug-2010
3	Henderson County DD No.1	Fed	20-Apr-2010	M.Acceptable	26-Aug-2010
4	Henderson County DD No.2	Fed	20-Apr-2010	M.Acceptable	26-Aug-2010
5	Sub-District No 1 of Drain Unit 1	Fed	2-Dec-2009	Acceptable	27-Aug-2010
	ncy Flood Area				
lar	k DeHaan				
1	Hunt DD & RR, LRR, JCR	Fed	11-Nov-09	Acceptable	29-Apr-10
2	Lima Lake DD	Fed	12-Nov-09	Acceptable	29-Apr-10
3	Indian Grave DD	Fed	10-Nov-09	M.Acceptable	29-Apr-10
4	Sny Island L & DD	Fed	16-Nov-09	M.Acceptable	26-Apr-10
5	South Quincy D & LD	Fed	5-Nov-09	Unacceptable	28-Jun-10



CorpsMap National Levee Database Web Reporting Too




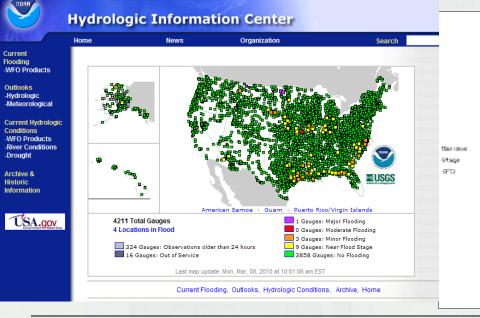
Jointly Developing and Sharing Information

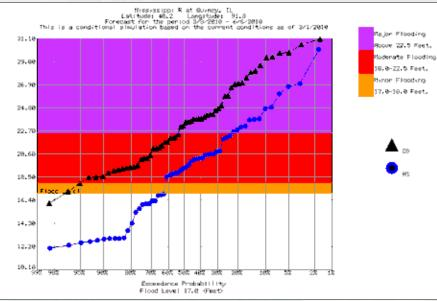
- Enhanced flood forecast info
- USACE National Levee Database access
- Illinois levee system conditions
- Critical levee elevations and freeboard forecasts
- Highly accurate inundation maps

National Weather Service

Overall flood risk

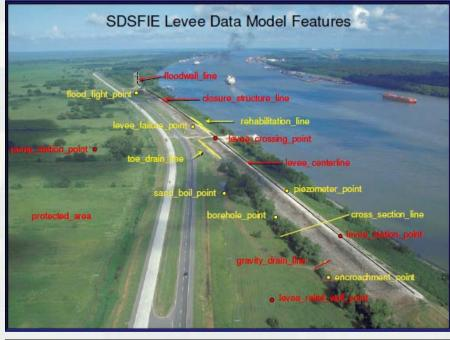


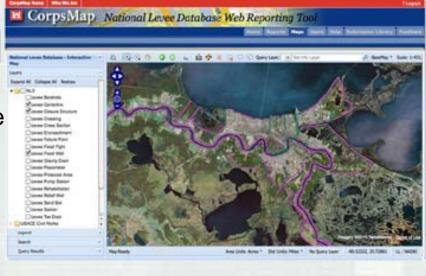


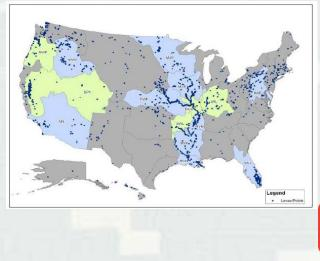


Jointly Developing and Sharing Information

- Enhanced flood forecast info
- USACE National Levee Database access
- Illinois levee system conditions
- Critical levee elevations and freeboard fore
- Highly accurate inundation maps
- Overall flood risk







Jointly Developing and Sharing Information

- Enhanced flood forecast info
- USACE National Levee Database accession
- Illinois levee system conditions
- Critical levee elevations and freeboard f
- Highly accurate inundation maps
- Overall flood risk



					9/15/201
		Levee Type	Date of Inspection	Inspection Rating	Report to Sponsor
Ro	ckford Flood Area				
	d Palmer				
1	Alpine Dam out of program	Fed			
2	DeKalb LFPP	Fed	1-Jul-2010	M.Acceptable	3-Sep-2010
3	Levings Lake Dam	Fed	14-Sep-2009	Acceptable	3-Sep-2010
4	Page Park Dam	Fed	14-Sep-2009	Unacceptable	Pending - Sept
5	Penny Slough D and L D	Fed	7-Jul-2010	M.Acceptable	3-Sep-2010
6	Loves Park Creek	Fed	6-Apr-2010	Acceptable	3-Sep-2010
7	South Branch Diversion Channel	Fed	14-Sep-2009	M.Acceptable	3-Sep-2010
8	Kent Creek LFP	Fed	14-Sep-2009	M.Acceptable	3-Sep-2010
9	Zuma-Canoe Special	Non-Fed	18-Aug-10	Unacceptable	14-Sep-10
Dre	sden Flood Area				
	nt Anderson				
1	Ottawa Township H S Levee	Fed	17-Nov-09	Acceptable	19-Jan-10
-	Citawa Township H S Levee	reu	17-1404-05	Acceptable	13-3dil-10
	nton Flood Area				
	ry Melaas				
1	Fulton LFP	Fed	4/19/2010 PI	LSC	
2	Galena LFP	Fed	Periodic	LSC	
3	Meredosia D & LD	Fed	25-Nov-2009	M.Acceptable	14-Sep-2010
Qu	ad City Flood Area				
Jos	h Cackley/Bob Riebe				
1	East Moline LFPP	Fed	13-Oct-09	Acceptable	30-Oct-09
2	Milan/Big Island LFP	Fed	10-Nov-09	M.Acceptable	19-Mar-10
3	Rock Island LFP	Fed	3-Nov-09	M.Acceptable	2-Mar-10
4	Rock Island Arsenal (Gov)	Fed			1
5	Andalusia	Non-Fed	17-Nov-09	M.Acceptable	19-Dec-09
Bu	lington Flood Area				
	Fleischman				
1	Bay Island D & LD	Fed	2-Dec-2009	M.Acceptable	23-Jul-2010
2	Drury DD	Fed	1-Feb-2010	M.Acceptable	27-Aug-2010
3	Henderson County DD No.1	Fed	20-Apr-2010	M.Acceptable	26-Aug-2010
4	Henderson County DD No.2	Fed	20-Apr-2010	M.Acceptable	26-Aug-2010
5	Sub-District No 1 of Drain Unit 1	Fed	2-Dec-2009	Acceptable	27-Aug-2010
0	ncy Flood Area				
	nk DeHaan				
1	Hunt DD & RR, LRR, JCR	Fed	11-Nov-09	Acceptable	29-Apr-10
2	Lima Lake DD	Fed	12-Nov-09	Acceptable	29-Apr-10
3	Indian Grave DD	Fed	10-Nov-09	M.Acceptable	29-Apr-10
4	Sny Island L & DD	Fed	16-Nov-09	M.Acceptable	26-Apr-10
5	South Quincy D & LD	Fed	5-Nov-09	Unacceptable	28-Jun-10
9	Contracting to de Lto	reu	0-1404-00	onocceptable	20-001-10

9/15/201

Jointly Developing and Sharing Information

- Enhanced flood forecast info
- USACE National Levee Database access
- Illinois levee system conditions

Critical levee elevations and freeboard forecasts

Quincy Flood Area Flood and Levee Freeboard Forecast

4/21/2011

Note: The overtopping stages below represent the stage at which the design level of protection is overtopped with no additional flood fight materials in place.

Drainage District	Reference	Stage			Forecasted	Freeboard	Crest
	Gage	Flood	Maj. Flood	Overtop	Crest	Estimate	Date
lowa							
Keokuk	L&D 19 at Keokuk, IA	16	19	29	19	10	24-Apr-11
Missouri							
Des Moines-Mississippi	L&D 19 at Keokuk, IA	16	19	26.6	19	7.6	24-Apr-11
Mississippi Fox 1	Gregroy Landing	15	25	26.7	20	6.7	26-Apr-11
Mississippi Fox 2	Gregroy Landing	15	25	24.5	20	4.5	26-Apr-11
Mississippi Fox 3	Gregroy Landing	15	25	24.1	20	4.1	26-Apr-11
Gregory	Gregroy Landing	15	25	25.2	20	5.2	26-Apr-11
Canton	L&D 20 at Canton, MO	17	22	28	19	9	24-Apr-11
Union Township	Quincy, IL	17	22.5	29.5	22.2	7.3	25-Apr-11
Fabius River	L&D 21 at Quincy, IL	17	22	29.6	21.3	8.3	25-Apr-11
Marion County	L&D 21 at Quincy, IL	17	22	28.3	21.3	7	25-Apr-11
South River	L&D 21 at Quincy, IL	17	22	30.1	21.3	8.8	25-Apr-11
Hannibal	Hannibal	16	24	32.6	22.4	10.2	25-Apr-11
Illinois							
Hunt-Lima Lake	Gregroy Landing	15	25	25.4	20	5.4	26-Apr-11
Indian Grave Upper	Quincy, IL	17	22.5	30.4	22.2	8.2	25-Apr-11
Indian Grave Lower	Quincy, IL	17	22.5	29.1	22.2	6.9	25-Apr-11
South Quincy	Quincy, IL	17	22.5	34	22.2	11.8	25-Apr-11
Sny Island - Reach I	Hannibal, MO	16	24	28.4	22.4	6	25-Apr-11
Sny Island - Reach II	Hannibal, MO	16	24	28.4	22.4	6	25-Apr-11
Sny Island - Reach III	Hannibal, MO	16	24	28.2	22.4	5.8	25-Apr-11
Sny Island - Reach IV	Hannibal, MO	16	24	28.6	22.4	6.2	25-Apr-11

Gage	Current Forecasted Crest	Crest Date	
L&D 19 at Keokuk	19	24-Apr-11	
Gregroy Landing	20	26-Apr-11	
L&D 20 at Canton, MO	19	24-Apr-11	
Quincy, IL	22.2	25-Apr-11	
L&D 21 at Quincy, IL	21.3	25-Apr-11	
Hannibal, MO	22.4	25-Apr-11	

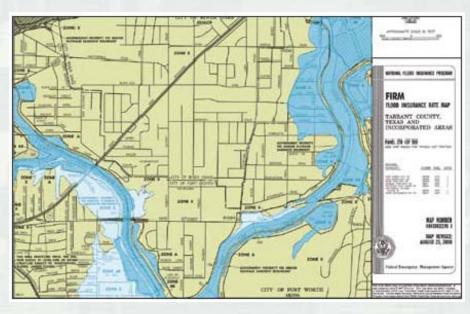
Change in Forecasted Crest							
19-Apr-11	20-Apr-11	21-Apr-11	22-Apr-11	23-Apr-11	24-Apr-11	25-Apr-11	
20	19.5	19					
21	20.3	20	1				
20.2	19.8	19	1				
23.2	22.7	22.2	1				
22.6	22.1	21.3	1				
23.6	22.9	22.4					

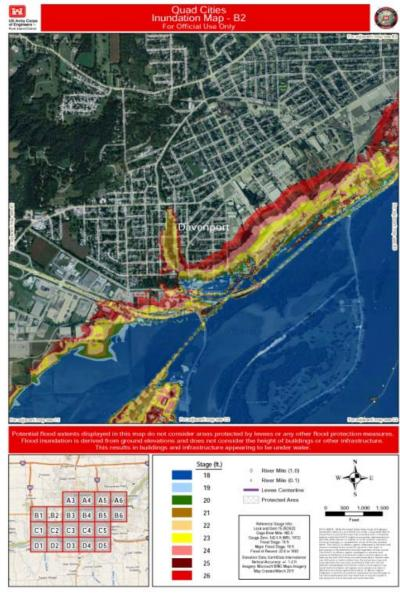


Jointly Developing and Sharing Information

- Enhanced flood forecast info
- USACE National Levee Database access
- Illinois levee system conditions
- Critical levee elevations and freeboard fore
- Highly accurate inundation maps

Overall flood risk






Jointly Developing and Sharing Information

- Overall Flood Risk
- 1. Flooding will happen
 - 100-year flood = 1% chance of flood occurring each year
- 2. No levee is flood-proof
 - 100-year levee = 26% chance of flooding over 30 years
- 3. Risks associated with flooding vary
 - Probability of flooding
 - Levee size and condition
 - Location of residences, businesses, infrastructure
- 4. Actions taken now will save lives and property
 - Risk communication
 - Community actions
 - Private citizen actions
 - Flood insurance









Partnered Implementation of Silver Jackets Efforts

- Flood preparedness public workshops
 - ✓ Four regional workshops
 - Illinois Emergency Management/USACE/FEMA/USACE/NWS
 - Well attended and supported
- Joint agency presentations at conferences
 - ✓ Illinois Association of Floodplain and Stormwater Managers Annual Conference
 - IDOT Annual Hydraulic Engineers Meeting
 - Topics: flood risk, levee inspections, rehabilitation, certification, accreditation
- Silver Jackets representation at State EOC
- Joint agency deployment to impacted areas









Results of Improved Coordination:

- Well attended conferences and workshops
- Better informed agencies, communities, and public
- Overall improved public's understanding of:
 - ✓ Their flood risk
 - How to prepare for and respond to flooding
 - ✓ How to work with Local, State, and Federal agencies











Questions?

Hank DeHaan USACE Partner - Illinois Silver Jackets 309-794-5853 Henry.C.DeHaan@usace.army.mil

Matthew Hunn USACE Partner - Illinois Silver Jackets 314-331-8568 Matthew.J.Hunn@usace.army.mil