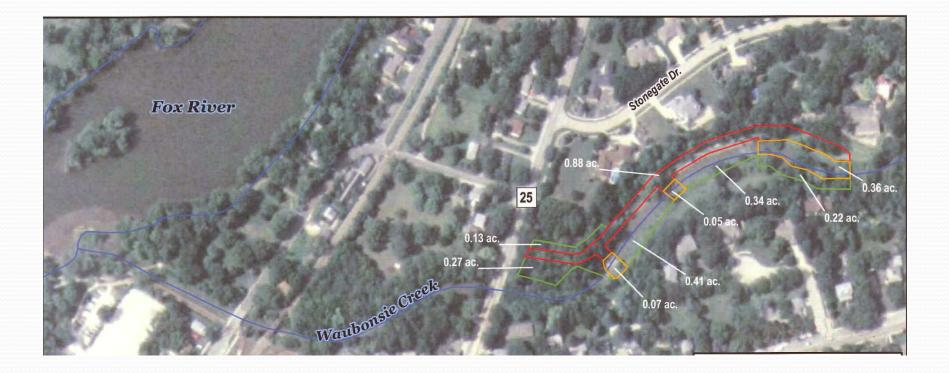
Waubonsie Creek Fish Passage: Oswegoland Park District Perspective

> 2011 Illinois River Conference Session B-2 October 3, 2011

STONEGATE PARK



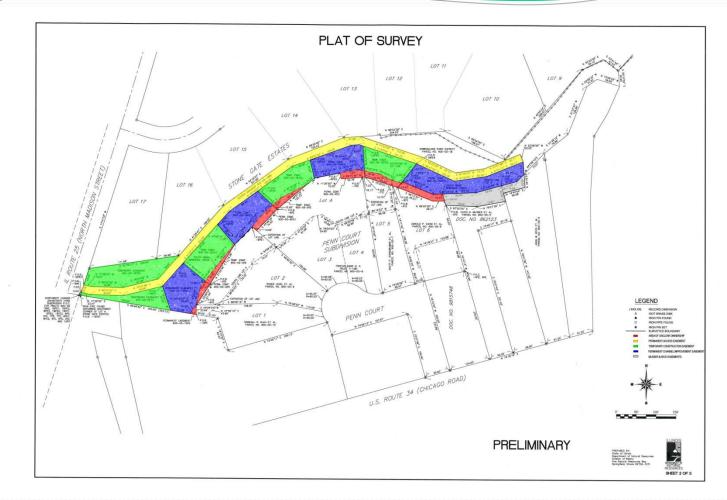
UPPER AND LOWER PFUND DAMS AND FOX BEND GOLF COURSE



GIS MAP IDENTIFYING PINs



WAUBONSIE CREEK CRITICAL RESTORATION PROJECT PINs



Color coded to differentiate types of easements











LOWER PFUND




LOWER PFUND



LOWER PFUND















LOWER STONEGATE PARK AREA

