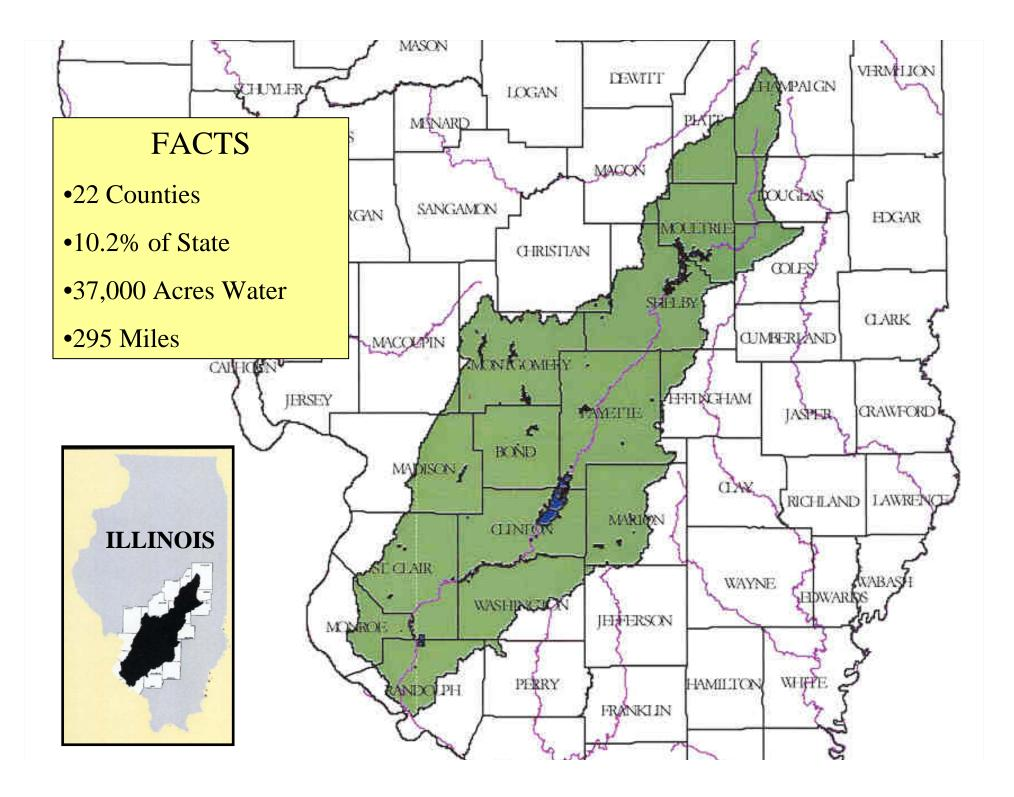
## Kaskaskia River Watershed

### Kaskaskia River Basin Initiative – Through Locally Led Efforts

Ed Weilbacher, Coordinator, USDA-NRCS Providing technical assistance to the Southwestern Illinois RC&D, Inc.



## Early History


- KVA Kaskaskia Valley Association
  - Formed in 1933 (war delayed implementation)
  - Flood Control only purpose
  - Carlyle Lake
    - Completed in 1965
  - Lake Shelbyville
    - Completed in 1970
  - Kaskaskia Navigation Project
    - Completed in 1974

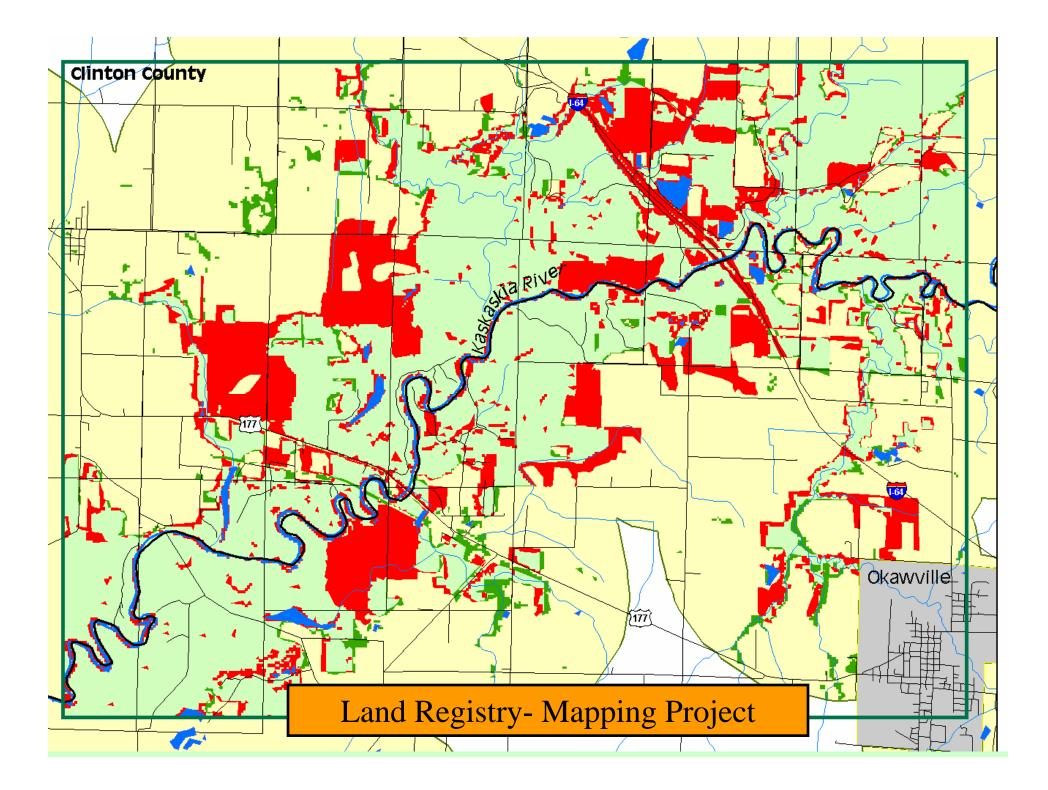


## Early Local Groups

- ORBC Okaw River Basin Coalition
  - Established 1974
- Mid Kaskaskia River Basin Coalition
  - Created shortly after ORBC
- Kaskaskia Industrial Dev. Corp. (KIDC)
  - Formed to promote economic development
  - Recently disbanded and merged with LKSI
- SWI RC&D created in 1987
- Lower Okaw River Basin Coalition (LORBC)









## **Cooperative Conservation Solutions**

- KRPLI Kaskaskia Resources/Private Lands Initiative (coordinated by SWI RC&D)
  - Prepared Stewardship Plan in 1995 response to FWS Refuge Proposal
- OKAW Original Kaskaskia Area Wilderness
  - formed as a result of the KRPLI Stewardship Plan





# American Heritage Rivers Proposal and Future Action

- Application prepared 1997
- Local opposition
  - against it to be against it



- Red Bud Meeting; threw the reporters out
- What the h\_ \_ are *STAKEHOLDERS*
- 2 year moratorium on application
  - Early beginnings of the creation of both KWA and Lower Kaskaskia Stakeholders Inc. (LKSI)

## Lower Kaskaskia Stakeholders, Inc.

- Lower group forms as a group of groups
- Name of Org from a word feared by locals
- Meets monthly
- Average attendance between 30 and 50
- Holds annual barge tour
- Service Projects
  - Floating "Do-Do"
  - River Clean-up with IEPA support
  - Tree Stabilization and other projects


# State and Federal Agencies Come Together with KWA

- WRDA-Navigation Project
  - Fish and Wildlife in 1996
  - Recreation in 2000
- Limited resources
- Sec. 1135
- Recreational Lakes Study
- Erosion Studies (Lower and Upper)



# **KWA Formalizes**

- Begin meeting as a group in 1998
- Formalizes KWA in July 2002
- Education and Communication
- Represents the Whole Watershed
- Holds Annual Summits since 2000
- Creates 4 sub-basins for board participation
- Prepared Issues and Opportunities Report



## Carlyle Lake Assn

Formed in response to recreation based flooding



## Lake Shelbyville Flood May 19<sup>th</sup> 2002 - 618.01

Day use, beaches, boat ramps & trails closed

- Roads and Parking lots underwater
- Sewage treatment facilities impacted

Wildlife management severely diminished

### C2000 Ecosystems ACCOMPLISHMENTS

#### Habitat Restoration:

- Forest 2,262 acres
- Prairie 1,894 acres
- Wetland 740 acres
- Riparian
- Streams

43 acres 6,500 feet

#### **Program Funding:**

- 117 Program Grants
- C2000 Funds \$3,500,337
- Matching Funds \$3,174,417

Total Project Cost\$6,674,754

### 1996 - 2006 **C2000 Ecosystem Program Grants in** the Kaskaskia River Watershed Basin **Ecosystem Partnerships** Upper \*\* Kaskaskia Carlyle \* Lake Caskaski Lower Kaskaskia River

SUPPORT



"A Partnership Is...

the relationship between people


with a cause,

in which each has equal status,

a certain independence, and

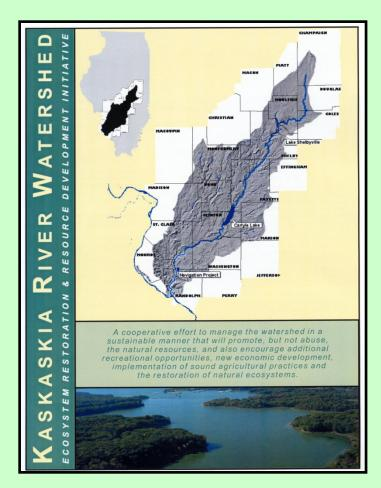
obligation to each other."

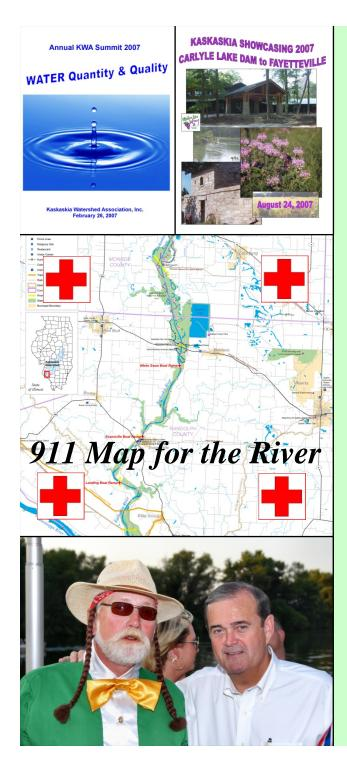
### Watershed Issues and Opportunities Report



An Ecosystem Approach to Issues & Opportunities

#### 4 Page Color Brochure





# **Recent Activities**

- CORPS recognizes Kaskaskia in its 5 year Strategic Plan
- Summit held Feb. 27, 2007
  - Focused on Water Quality and Quanity
- Showcasing at Hidden Lake Winery
- \$60,000 Prairie State Energy Settlement
- 911 Signage and 7 Ambulance/Helicopter points
- LKSI Holds Annual Barge Trip





### **Informational Stops**





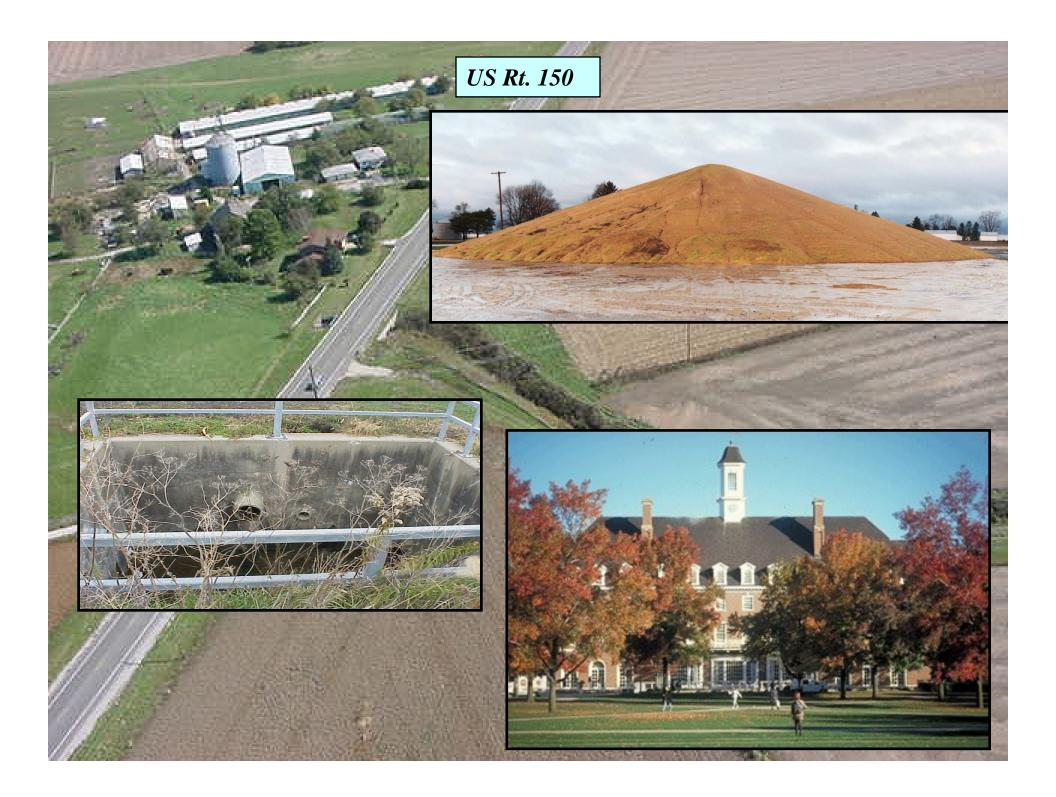


### WRDA support for Kaskaskia Watershed


- COMPREHENSIVE WATERSHED PLAN
  - a vital to tra bank erosion, to he entire an K abitat for t p r agriculture, ies; annels and vith the communities, ation facilities. lando

## To the Future

- Still Seeking CREP designation
- WRDA support for Kaskaskia Watershed
- Revision of the Work Plan
- Implementation of Priority Projects
- Continued support and utilization of the IDNR Partners for Wildlife Program
- Support for I-Space
- Support of Statewide SAFE Proposal












.







Ed Weilbacher, Coordinator USDA NRCS assisting the Southwestern Illinois RC&D, Inc. Mascoutah, IL 618 566-4451 ext. 11 ed.weilbacher@il.usda.gov